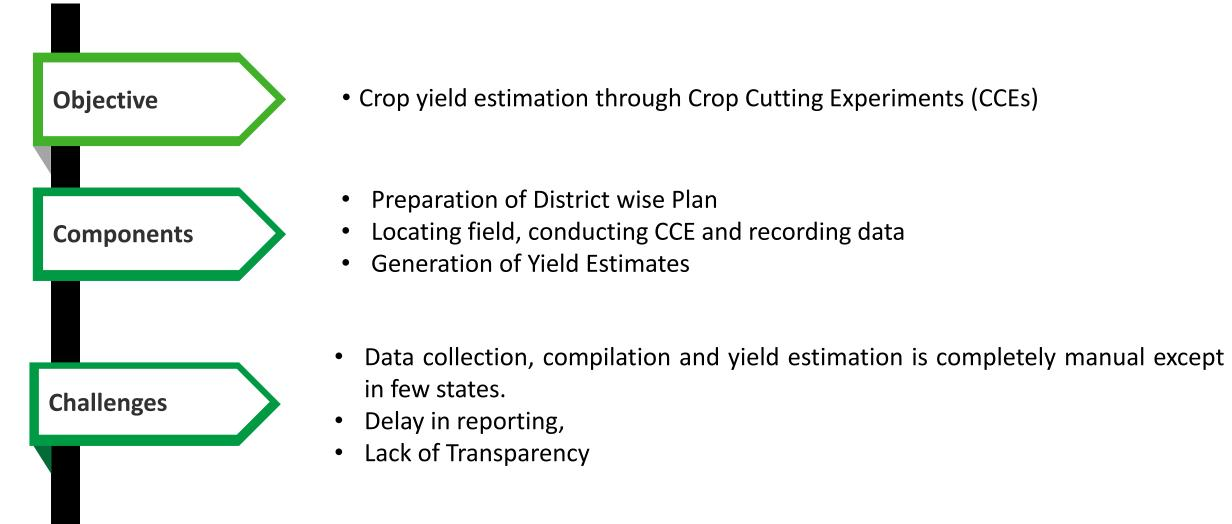
GCES Web Portal

GCES Overview



Automation – Mobile App & Web Portal



Digitization of all the 3 process of Yield estimation through GCES



Real time recording of CCE results



Real time reporting and monitoring of CCEs



GPS enabled application will ensure transparency in the system



Generating crop yield estimates just after harvesting



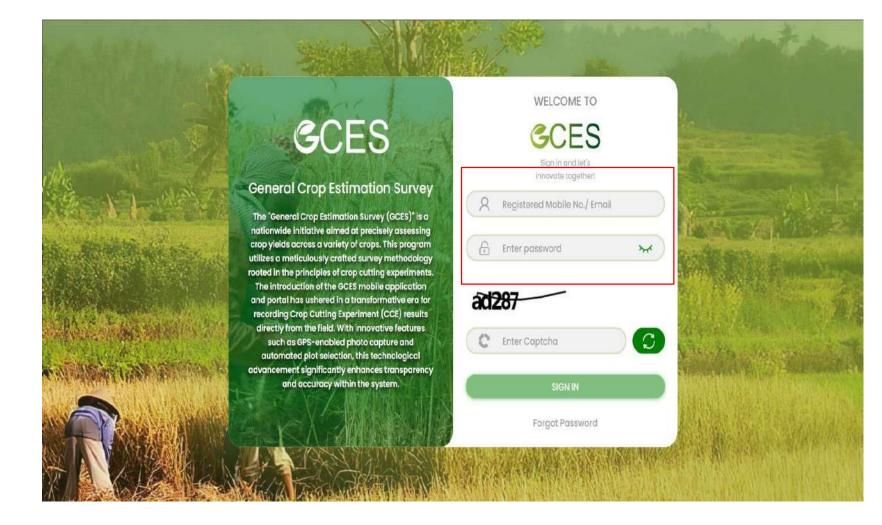
Reliable Crop Yield Estimates

Functionalities of GCES Web Portal

- User Management
- Crop Cutting Experiment allotment
- CCE survey review
- Crop Acreage
- Crop wise yield estimation

To start with go to <u>https://gces.dac.gov.in</u>, a login screen would appear.

Initially State Login and Password will be provided by Ministry



Administrative Units and Hierarchy



Administrative Units and Hierarchy (Contd)



User management – User

GCES								🕓 🙎 su	manSTATE
		×	User management/ Use	er				$\int \mathcal{D}$	
Administrative Units and Land	>	4							
User Management	~	20	+Add New User						
Users			Territory	User Role					
Add Primary Worker			District	•	~				
Master List	>	°Q						Search.	Q
CC Experiment Allotment		>	Userld î↓	Name of User $\uparrow\downarrow$	User Role ↑↓	Email Address 1	Mobile Number 1	Created on 1	Curr
Crop Acreage	>	50	TEH_2_S_1116	SantoshTEHSIL	Tehsil	santosh@yopmail.c om	7687367626	22-09-2023	Ac
Crop wise Yield & Production Estimation		>	TEH_1_S_1116	Manoj Kumar	Tehsil	manoj@yopmail.co m	7852872087	21-09-2023	Ac
CCE Survey Review	>	-	la la 🔜 s		4				2.42

Website Content Owned & Managed by Department of Agriculture & Farmers Welfare | MaA & FW | Government of India Designed and Developed by DAD/IT, Ministry of Agriculture, New Delhi, India. Last Updated On: 24 Aug 2023

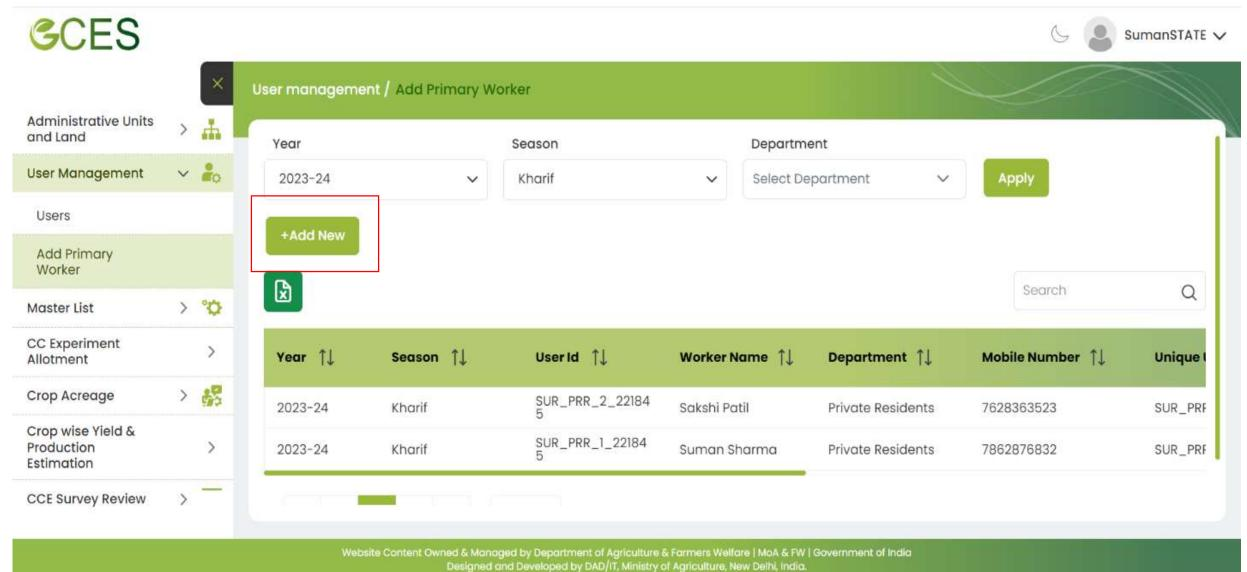
User management- User (Contd)

GCES		Add New User				×	Sume	anSTATE 🗸
Administrative Units and Land	× 0	Territory District	~	User Role District	~			
User Management Users	~ #p	State*	~	District*	~			
Add Primary Worker Master List	> °0	User Name*		Designation*	~		Search.	٩
CC Experiment Allotment Crop Acreage	> > 55	Department*		Mobile Number*		ŤJ	Created on 1	Curr
Crop wise Yield & Production Estimation	>	Select Department Email Address*	~	Enter Mobile Number			21-09-2023	Ac
CCE Survey Review	> —	Enter Email Address		II. Ministry of Agriculture, New Deini, India.				

User management- User (Contd)

GCES								🕓 🔕 Sur	manSTATE
		×	User management/ Use	ər				\square	
Administrative Units and Land	>	#							
User Management	~	20	+Add New User						
Users			Territory	User Role					
Add Primary Worker			District	•	~				
Master List	>	° O						Search.	Q
CC Experiment Allotment		>	User Id ↑↓	Name of User ↑↓	User Role ↑↓	Email Address 🏦	Mobile Number 1	Created on ↑↓	Curr
Crop Acreage	>	-	TEH_2_S_1116	SantoshTEHSIL	Tehsil	santosh@yopmail.c om	7687367626	22-09-2023	Ac
Crop wise Yield & Production Estimation		>	TEH_1_S_1116	Manoj Kumar	Tehsil	manoj@yopmail.co m	7852872087	21-09-2023	Ac
CCE Survey Review	>	-			1			2 12 34	

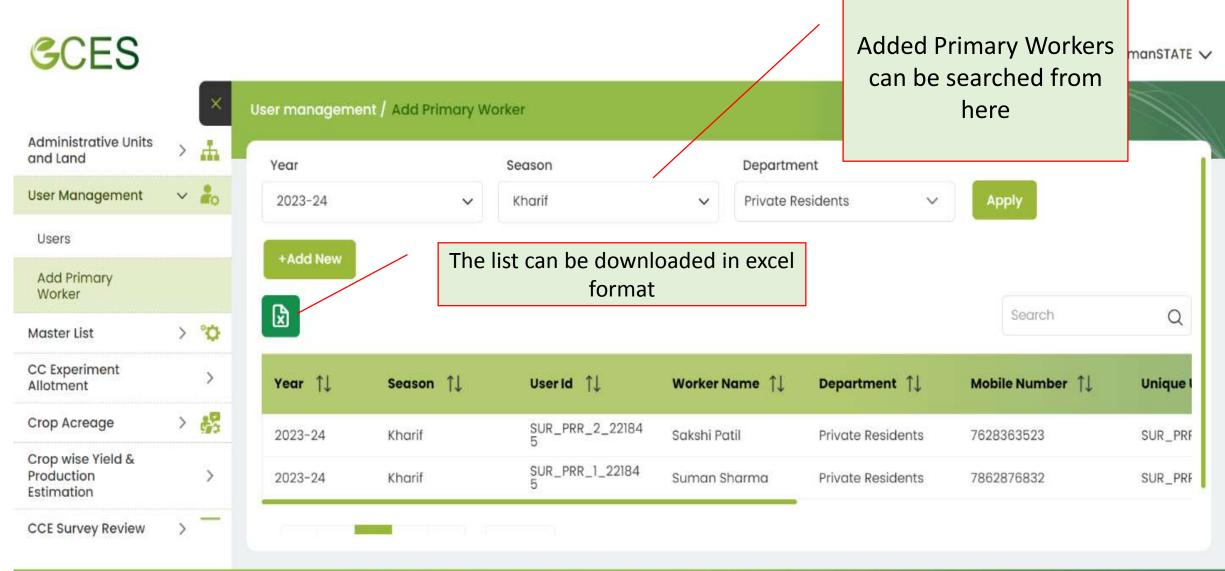
Website Content Owned & Managed by Department of Agriculture & Farmers Welfare | MoA & FW | Government of India Designed and Developed by DAD/IT, Ministry of Agriculture, New Delhi, India. Last Updated On: 24 Aug 2023



Add Primary Worker Add Primary Worker Please provide following details to register new primary Worker. Please provide following details to register new primary Worker. Personal Details	
Personal Details	
First Name* Last Name* Father Name*	
Users Enter First Name Enter Last Name Enter Father Name	
Add Primary Worker Contact	
Master List Email Address Mobile Number*	Q
CC Experiment Allotment Enter e-mail Address Enter Mobile Number	Unique I
Crop Acreage Assign Village for CCEs	SUR_PRF
Crop wise Yield & State* District* Taluka*	SUR_PRF
CCE Survey Review > BIHAR > ARARIA > Araria >	
City / Village*	
Select Village uesigned and beveloped by DAD/II, Ministry of Agriculture, New Deini, India. Last Updated On: 24 Aug 2023	

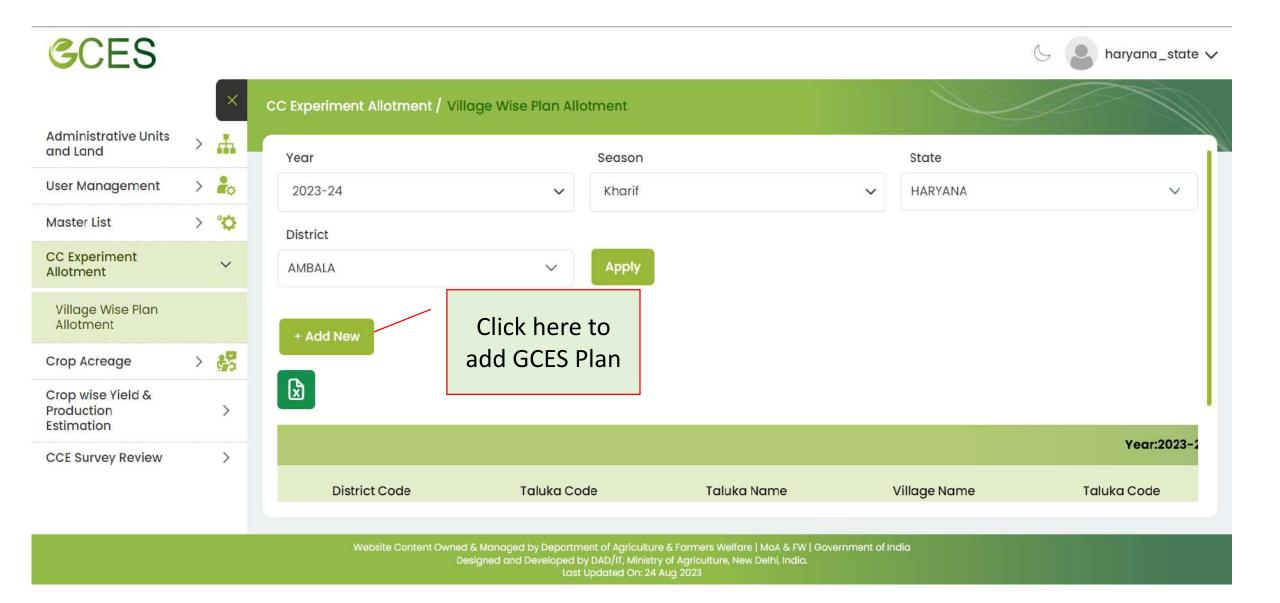
GCES	Add Primary Worker						X		umanSTATE 🗸
	Contact								
Administrative Units	Email Address		Mobile Number*						
User Management 🗸	Enter e-mail Address		Enter Mobile Number						
Users	Assign Village for CCEs								
Add Primary	State*		District*		Taluka*				
Worker Master List	BIHAR	~	ARARIA	~	Araria		~		Q
CC Experiment	City / Village*								
Allotment	Select Village	~						er 1↓	Unique I
Crop Acreage									SUR_PRF
Crop wise Yield &									
Production Estimation	Note: This Worker should remain	active for the c	urrent ficeal year and						SUR_PRF
CCE Survey Review	Note: This Worker should remain current season only.		anent nscar year ana			Cancel	Add		
		Designe	a and Developed by DAD/H, Ministry of Agi Last Updated On: 24 Aug 20	iculture, New L	Jeimi, India.				

GCES								68	SumanSTATE
		×	User manageme	nt / Add Primary Wo	orker			D	Ì
Administrative Units and Land	>	*	<u></u>						
User Management	~	20	+Add New						
Users								(
Add Primary Worker								Search	Q
Master List	>	°Ø	Year ↑↓	Season ↑↓	User Id ↑↓	Worker Name 斗	Department ↑↓	Mobile Number ↑↓	Unique
CC Experiment Allotment		>	2023-24	Kharif	SUR_PRR_2_22184 5	Sakshi Patil	Private Residents	7628363523	SUR_PRF
Crop Acreage	>	-	2023-24	Kharif	SUR_PRR_1_22184 5	Suman Sharma	Private Residents	7862876832	SUR_PR
Crop wise Yield & Production Estimation		>		1 H	10 🔻 item per page			1-3	2 of 2 items
CCE Survey Review	>	\equiv	· · · · ·						



Website Content Owned & Managed by Department of Agriculture & Farmers Welfare | MaA & FW | Government of India Designed and Developed by DAD/IT, Ministry of Agriculture, New Deihi, India. Last Updated On: 24 Aug 2023

CCE Experiment Allotment




CCE Experiment Allotment (Contd)

GCES				Village Wise Plan Allotment	×	68	SumanSTATE 🗸
		×	CC Experiment Allotment / Ville	District*			
Administrative Units and Land	>	.	Year	ARARIA	~	State	
User Management	> .	io.	2023-24			✓ BIHAR	~
Master List	>	ø	District	Taluka*			
CC Experiment Allotment		~	ARARIA	Araria		/ 1. Multiple Crops can	
Village Wise Plan Allotment			+ Add New	Village*	~	be selected 2. Selection of Crops	
Crop Acreage	>	-		Crop*		for Driage	
Crop wise Yield & Production Estimation		×		Select Crop	~		
CCE Survey Review	>	-		Weather crop is Driage?"			Year:, S
			District Code		_	Villaae Name Villaa	le Code
			Website Content Owned	Cancel	Submit	V Government of India	
			De	ligned and Developed by DAD/11, Ministry of Ag Last Updated On: 24 Aug 20	nculture, New Deini, India. 23		

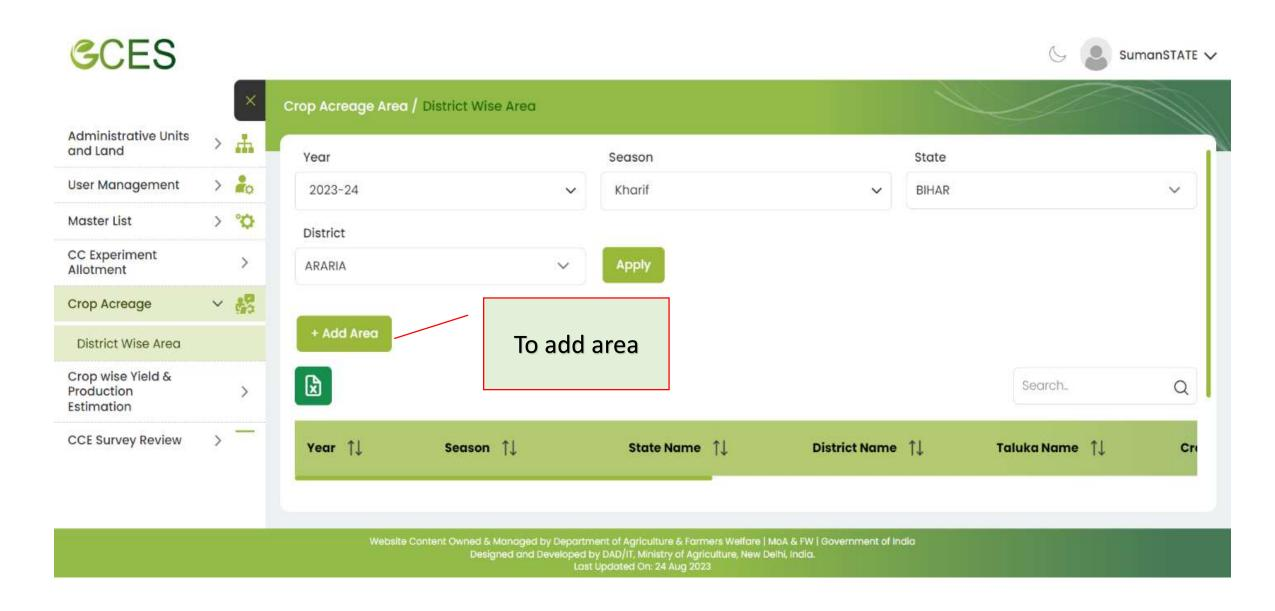
CCE Experiment Allotment (Contd)

GCES SumanSTATE V × CC Experiment Allotment / Village Wise Plan Allotment Administrative Units ÷ > and Land Year Season State > 📩 User Management 2023-24 Kharif BIHAR V \sim V > 0 Master List District **CC** Experiment V Apply ARARIA \sim Allotment Village Wise Plan Allotment + Add New > Crop Acreage Crop wise Yield & Production > Estimation Year:, S **CCE Survey Review** > **District Code** Taluka Code Taluka Name Village Name Village Code Website Content Owned & Managed by Department of Agriculture & Farmers Welfare | MoA & FW | Government of India Designed and Developed by DAD/IT, Ministry of Agriculture, New Delhi, India. Last Updated On: 24 Aug 2023

CCE Experiment Allotment (Contd)



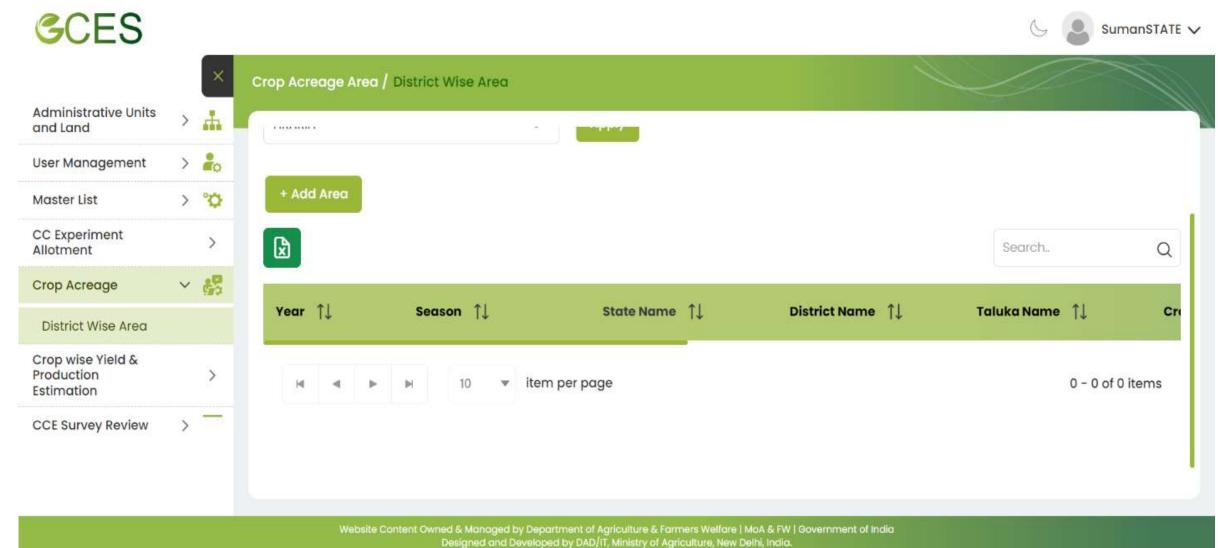
Crop Acreage



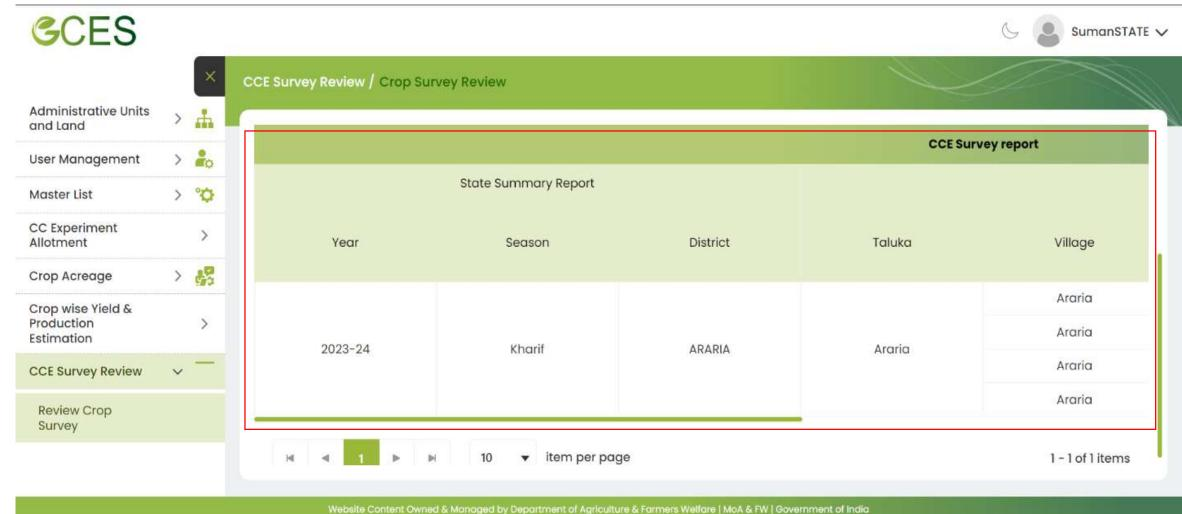
Crop Acreage (Contd)

Add District Wise Area				K. O Sumar
2023-24		~	Kharif	~
State*			District*	
BIHAR		~	ARARIA	~
Taluka*				
Araria		~		
Crop*				
Adulsa		~		
Crop Name	Irrigated	UnIrrigated	Total Area (Irr+Unirr)	Total Area
Adulsa	0	0	0	0
				Connect
		Designed and Developed by DAD/11.	Ministry of Agriculture, New Deini, India.	Cancel Submit

Crop Acreage (Contd)



CCE Survey Review



Designed and Developed by DAD/IT, Ministry of Agriculture, New Deihi, India.

Data entered through mobile application can be viewed in portal as well

List 2 10 10 10 10 10 10 10 10 10 10 10 10 10		Comp Surgements	> 🚠 > 🚴 > 🗞 > 🌣	nfiguration / Crop Survey Forms Form-1 Form-2 Form-3		Experiment No. 5434	<mark>Уеаг</mark> 2023-24
figuration / Gtop Survey Forms	Form 2		> <u>*</u> > ~			Season Kharif District BILASPUR Village Badsay (292)	Crop Sorghun Mandal/ Bharari Highest : 15
Experiment No. Year 5434 2023-24 District Mondal BILASPUR Bharari	Section Sorghum Village Badsay (292)	Crop Rhanf		Selected Survey No.		4-digit Random Number 2023-24	
Picking/Non-Picking Vos No Actual Green Weight taken for driage (Kgs.6ms.) 25	Date of Hervest 10/11/2023 Date of completion of dridge 01/10/2023	Green Weight (Kgs.Gms.) 15 Dried Weight (Kgs.Gms.) 15		Selected Survey no. is rejected?	Finally Selected Survey Nur 4		IRR/Un-IRR Irrigated UnIrri

Form 1

te Concert Owned & Managed by Department of Agriculture & Formers Walters | McA & HW | Government Designed and Developed by DAD/IT, Almostry of Agriculture, New Dahi, India.

THANK YOU